PRESQUE ISLE COUNTY, MICHIGAN

Accountability & Transparency Report **Performance Dashboard**

Prepared November 2023

© 2023 MGT mgtconsulting.com



Table of Contents

Fiscal Stability Indicators	
2 Year Comparisons	3
Multiple Year Trends	5
Economic Strength Indicators	
2 Year Comparisons	9
Multiple Year Trends	10
Public Safety Expenditures and Crime Statistics	
2 Year Comparisons	12
Multiple Year Trends	13
Infrastructure – Roads & Bridges, Safety, and Conditions	
2 Year Comparisons	14
Multiple Year Trends	16
Quality of Life	
Quality of Life Indicators	19
Recreation & Culture	
2 Year Comparisons	22
Multiple Year Trends	22
Population Demographics	
Racial Diversity	23
Multi-County Agencies	
District Health Department #4	24
Northeast Michigan Community Mental Health Authority	25



2 Year Comparisons

	FY2		FY21-22	% Change	Trend
General Fund Balance					
General Fund expenditures	\$	5,885,130	\$ 6,290,639	6.9%	\sim
General Fund revenues	\$	5,960,389	\$ 6,410,125	7.5%	\sim
General Fund balance	\$	1,083,366	\$ 1,202,886	11.0%	\sim
General Fund balance, as % of expenditures		18.4%	19.1%	3.9%	\sim
Governmental Funds					
Expenditures, all governmental funds, per capita	\$	617.46	\$ 654.01	5.9%	\sim
Revenues, all governmental funds, per capita	\$	645.21	\$ 664.28	3.0%	\sim
Governmental funds, fund balance	\$	2,279,464	\$ 2,413,375	5.9%	
Long-Term Debts - Governmental Funds					
Total governmental long-term debt obligations	\$	835,187	\$ 768,301	-8.0%	
Notes payable		665,137	563,668	-15.3%	
Interest		84,550	61,071	-27.8%	
Vested sick leave		85,500	143,562	67.9%	
Governmental total long-term debt, per capita	\$	64.36	\$ 58.91	-8.5%	
Payment on long-term debt, due within one year	\$	124,948	\$ 124,948	0.0%	\Leftrightarrow

Change is positive; Performance is improving

Change is negative; Performance is improving

Change is positive; Performance is neutral/not applicable

Change is neutral; Performance is neutral/not applicable

Change is positive: Performance is declining

Change is negative; Performance is declining

Change is negative; Performance is neutral/not applicable

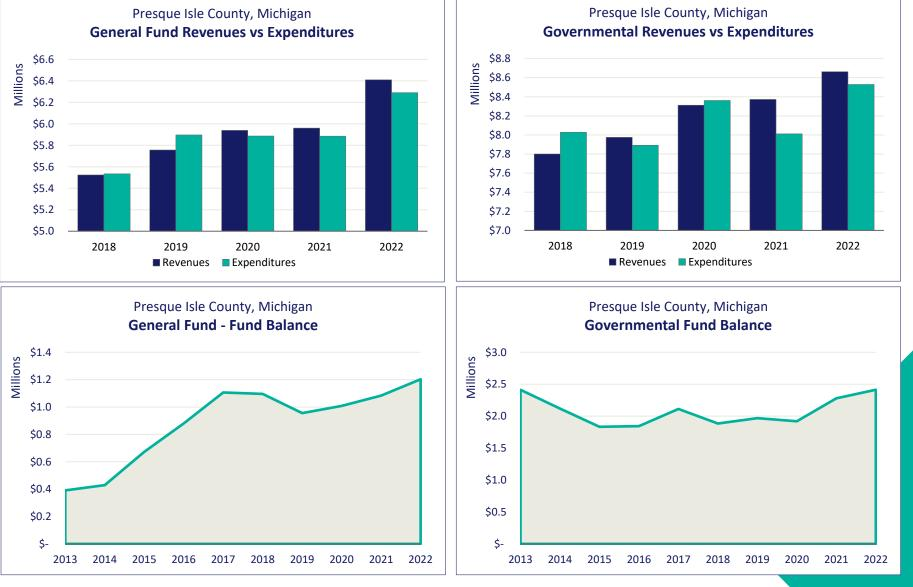


Presque Isle County, Michigan | Performance Dashboard Fiscal Year 2022 | Prepared November 2023

Fiscal Stability Indicators 2 Year Comparisons - Continued

	 FY20-21	 FY21-22	% Change	Trend
ERS Defined Benefit Pension Plan				
Over- (Under-) funded defined benefit pension plan liability	\$ (5,878,441)	\$ (5,321,077)	-9.5%	
Percent of defined benefit pension plan funded	62.7%	68.1%	8.6%	
Pension liability as a percent of General Fund revenue	98.6%	83.0%	-15.8%	
Ratio of employees to retirees	0.896	0.761	-15.0%	
Annual employer contribution	\$ 612,726	\$ 600,371	-2.0%	
posit Credit Risk				
Percent of bank balance exposed to risk (uninsured/uncollateralized)	93.6%	93.3%	-0.3%	
vernmental Investments				
Investments made	\$ -	\$ -	n/a	\Leftrightarrow
able Valuation				
Taxable valuation of property (in \$1,000s)	\$ 704,539	\$ 730,452	3.7%	$\mathbf{\sim}$
ital Assets				
Net governmental capital assets, less depreciation	\$ 2,062,678	\$ 2,018,249	-2.2%	

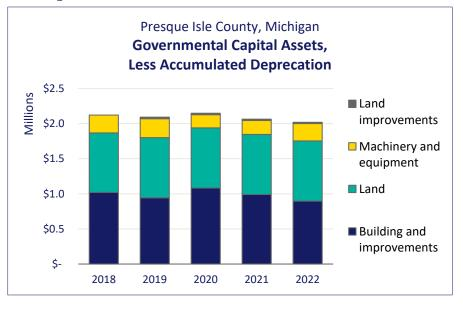
Multiple Year Trends

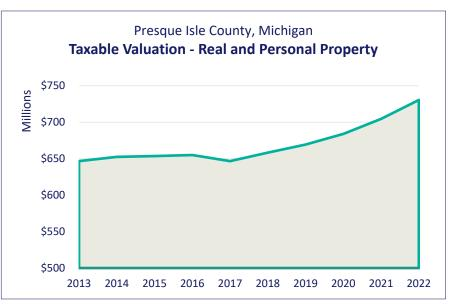
















Economic Strength Indicators

2 Year Comparisons

	2021	2022	% Change	Trend
Population				
Presque Isle County population	12,976	13,041	0.5%	$\overline{}$
	2020	 2021	% Change	Trend
Age Distribution				
Under 5 years old	3.9%	3.9%	0.0%	\Leftrightarrow
Ages 5 - 17 years old	11.9%	12.0%	0.8%	$\overline{}$
Ages 18 - 64 years old	52.6%	52.5%	-0.2%	
Ages 65 years old and over	31.6%	31.6%	0.0%	\Leftrightarrow
Employment and Income				
Median household income	\$ 48,734	\$ 52,181	7.1%	$\overline{}$
Per capita income	\$ 30,068	\$ 31,422	4.5%	$\overline{}$
Unemployment rate	6.4%	6.7%	4.7%	
Percent living below poverty level	13.4%	13.1%	-2.2%	
Education				
Percent over 25 with Bachelor's degree or higher	18.8%	19.2%	2.1%	$\overline{}$
Percent over 25, High School graduate or higher	90.1%	90.8%	0.8%	$\overline{}$

Change is positive; Performance is improving

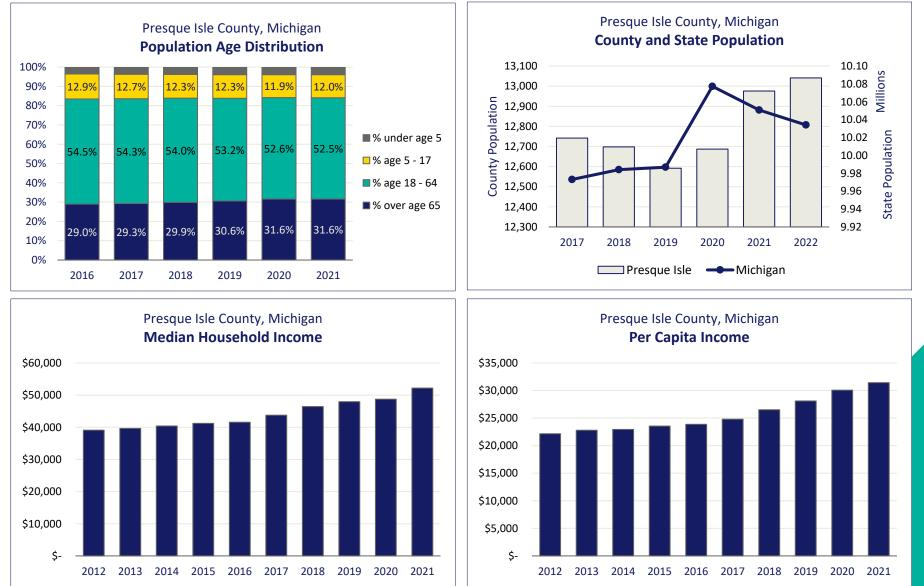
- Change is negative; Performance is improving
- Change is positive; Performance is neutral/not applicable
- Change is neutral; Performance is neutral/not applicable

Change is positive: Performance is declining

Change is negative; Performance is declining

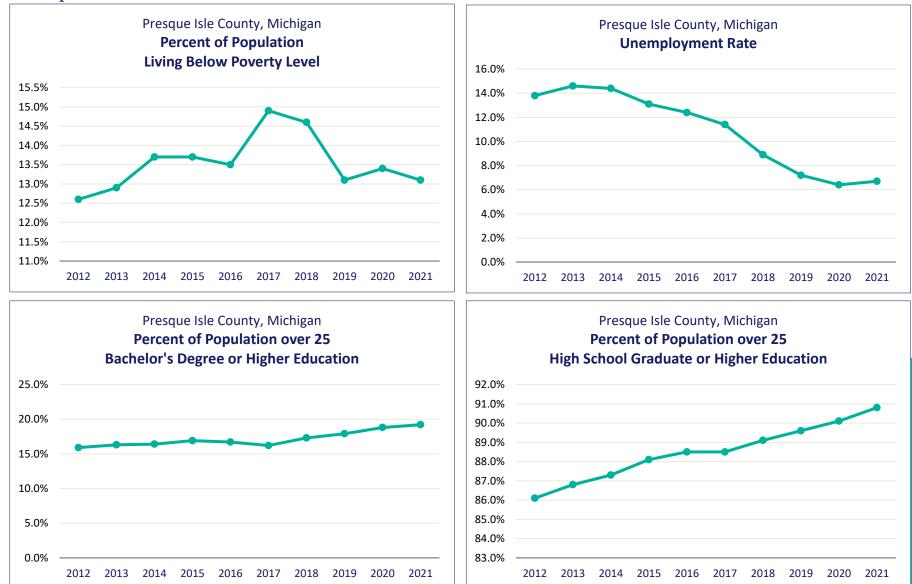
Change is negative; Performance is neutral/not applicable

Economic Strength Indicators





Economic Strength Indicators







Public Safety Expenditures and Crime Statistics

2 Year Comparisons

	FY20-21	 FY21-22	% Change	Trend
Public Safety Expenditures				
Public Safety expenditures - General Fund	\$ 1,425,093	\$ 1,568,635	10.1%	\sim
Public Safety's share of total General Fund expenditures	24.2%	24.9%	3.0%	\sim
Public Safety expenditures - all governmental funds	\$ 1,795,239	\$ 1,962,852	9.3%	\sim
Public Safety's share of total governmental expenditures	22.4%	23.0%	2.7%	\sim
	 2021	 2022	% Change	Trend
Crime Statistics				
Crimes against persons	81	64	-21.0%	
Crimes against property	35	28	-20.0%	
Crimes against society	66	61	-7.6%	
All other crimes	45	42	-6.7%	
Total number of incidents	227	195	-14.1%	
Total incidents, per 1,000 population	17.49	14.95	-14.5%	



- Change is negative; Performance is improving
- Change is positive; Performance is neutral/not applicable
- Change is neutral; Performance is neutral/not applicable
- Change is positive: Performance is declining

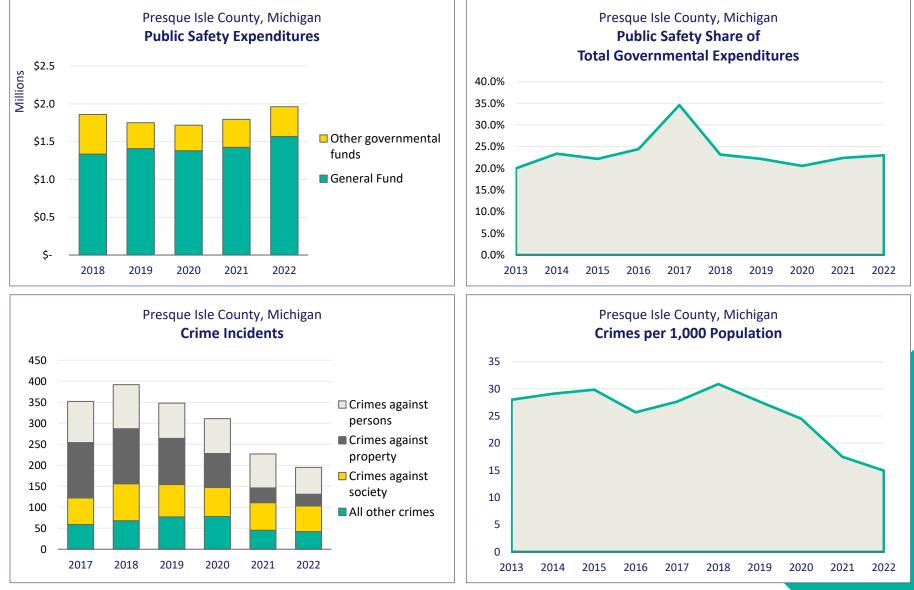
Change is negative; Performance is declining

Change is negative; Performance is neutral/not applicable

•

Public Safety and Crime Statistics

Multiple Year Trends







2 Year Comparisons

	2021	1	2022	% Change	Trend
County Road Commission expenditures*	\$ 6,712,728	\$	5,789,946	-13.7%	
*no road expenditures in governmental funds Infrastructure - Bridges					
"Good" bridges	16		16	0.0%	\Leftrightarrow
"Fair" bridges	18		18	0.0%	\Leftrightarrow
"Poor" bridges	2		2	0.0%	\Leftrightarrow
"Severe" bridges	2		2	0.0%	\Leftrightarrow
Road Conditions, Federal Aid lane miles, Road Commission Roads					
"Good" miles	149.4		70.0	-53.1%	
"Fair" miles	141.9		225.1	58.6%	
"Poor" miles	131.6		127.9	-2.8%	
Road Conditions, Federal Aid lane miles, all roads					
"Good" miles	200.4		77.1	-61.5%	
"Fair" miles	306.7		427.1	39.3%	
"Poor" miles	134.6		137.6	2.2%	

- Change is positive; Performance is improving
- Change is negative; Performance is improving
- Change is positive; Performance is neutral/not applicable
 - Change is neutral; Performance is neutral/not applicable
- Change is positive: Performance is declining
- Change is negative; Performance is declining
- Change is negative; Performance is neutral/not applicable



2 Year Comparisons - Continued

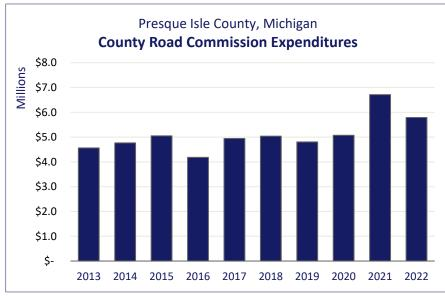
	2021		% Change	Trend
Traffic Crashes				
Total traffic crashes	549	624	13.7%	
Injuries from crashes	41	55	34.1%	
Fatalities from crashes	3	2	-33.3%	
Alcohol- or drug-related crashes	19	24	26.3%	
Crashes involving deer	418	465	11.2%	
Licensed Drivers				
Total number of licensed drivers	11,005	11,172	1.5%	
Annual miles traveled	160,829,391	158,054,303	-1.7%	

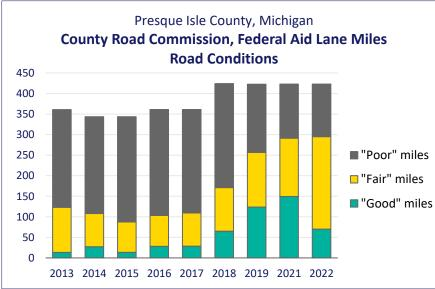
- Change is positive; Performance is improving Change is negative; Performance is improving
- Change is positive; Performance is neutral/not applicable
- Change is neutral; Performance is neutral/not applicable
- Change is positive: Performance is declining

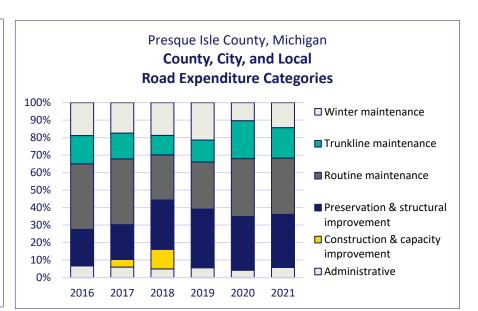
Change is negative; Performance is declining

Change is negative; Performance is neutral/not applicable

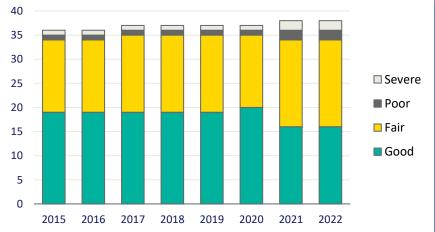
Multiple Year Trends



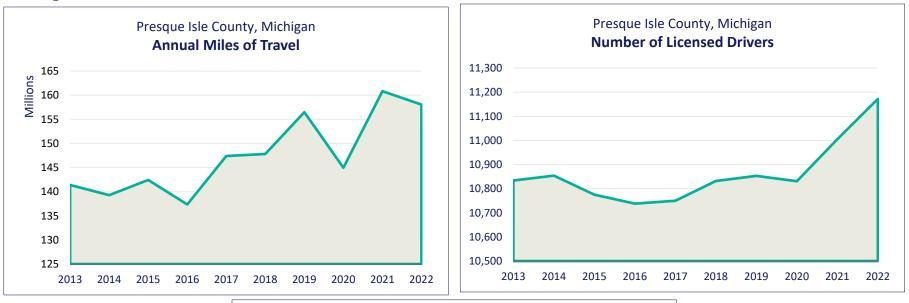


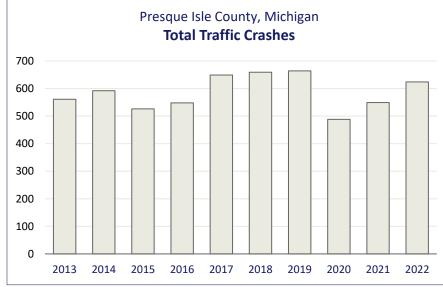






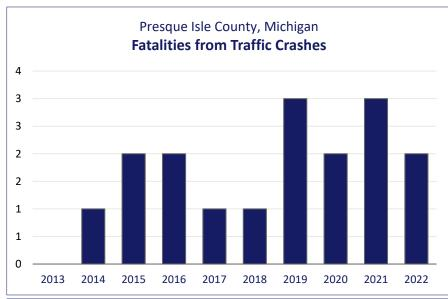






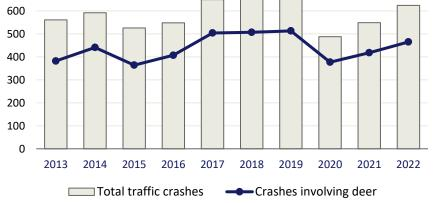


Multiple Year Trends - Continued



Presque Isle County, Michigan **Crashes Involving Alcohol and/or Drugs**









Presque Isle County, Michigan | Performance Dashboard Fiscal Year 2022 | Prepared November 2023

Quality of Life

Indicators and General Statistics

Land Use

The total area of Presque Isle County is 2,573 square miles, of which 659 square miles are land and 1,914 square miles are water. The County has 72 miles of Lake Huron shoreline.

Lakes

There are over 80 lakes (over 15,000 acres of lakes) in Presque Isle County. The DNR provides maps for 46 of them on their website: www.michigan.gov/dnr/ The largest of these lakes are:

- Grand Lake, 5,660 acres
- Long Lake (shared with Alpena County), 5,652 acres
- Augusta Lake, 529.5 acres

State Forest

Mackinaw State Forest is over 717,500 acres of land in Presque Isle, Alpena, Antrim, Charlevoix, Emmet, Montmorency, and Otsego counties. There are four State Forest campgrounds within Presque Isle County:

- Shoepac Lake
- Tomahawk Creek
- Tomahawk Lake
- Ocqueoc Falls

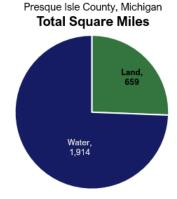
State Parks

There are four State Parks within the county, accounting for over 5,500 acres

- Thompson's Harbor State Park, 5,109 acres
- Hoeft State Park, 301 acres
- Onaway State Park, 158 acres
- Rockport State Park

State Recreation Areas

The Rockport Recreation Area, with a total of 4,237 acres, is shared with Alpena County on the southern border of Presque Isle County





Quality of Life Indicators and General Statistics - Continued

County Park

The County maintains the 40 Mile Point Lighthouse Park, approximately 22 acres

Ocqueoc Outdoor Center, 23 acres on Ocqueoc Lake and managed by the County's MSU Extension, with bunk houses, classrooms, and other facilities. Used for camps, retreats, trainings, and outdoor recreation.

Trails

Over 200 miles of hiking, biking, and cross-country skiing trails, including:

- North Eastern State Trail, with a total length of 70 miles through Cheboygan, Presque Isle, and Alpena counties
- Mackinaw City Hawks Trail, with a total length of 60 miles through Cheboygan and Presque Isle counties
- Black Mountain Pathway, with a total length of 30 miles

Over 240 miles of ATV/ORV trails, including:

- Atlanta Trail, with a total length of 82 miles through Montmorency and Presque Isle counties
- High County Pathway, with a total length of 80 miles through Cheboygan, Otsego, Montmorency, and Presque Isle counties
- Black Lake Trail, with a total length of 38 miles through Cheboygan and Presque Isle counties

State Wildlife Management Areas

The Tomahawk Creek Flooding State Wildlife Management Area, 170 acres

Transportation

County Marinas

- There are 3 marinas along the Lake Huron shore

County Airports

- Rogers City County Airport – 1 runway, 8 hangers



Quality of Life Indicators and General Statistics - Continued

Broadband Internet Access

As of July 2023:

- 100% of households had access to 2 or more providers of >100 Mbps broadband.
- 54.1% of residences have >25 Mbps service installed.
- 52.6% of residences have >100 Mbps service installed.

Culture

Historical Markers and Places

- 14 sites registered with Michigan State Historic Preservation Office
- 11 locations on the National Registry of Historic Places
- 5 locations listed on both the State and National registers

Museums

- The Presque Isle County Historical Museum
- Great Lakes Lore Maritime Museum
- Millersburg Historic Depot
- Onaway Museum

Annual Festivals

- Rogers City Nautical Festival
- Posen Potato Festival
- Onaway 4th of July Parade



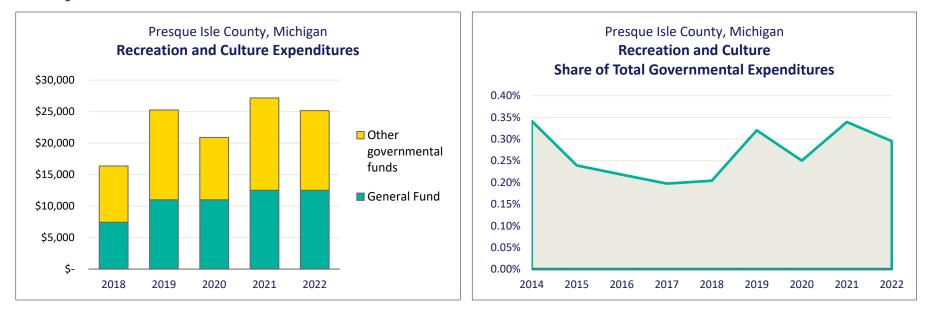
Recreation & Culture

2 Year Comparisons

	FY20-21		FY21-22		% Change	Trend
ecreation & Cultural General Fund Expenditures						
Recreation & Cultural expenditures	\$	12,500	\$	12,500	0.0%	\Leftrightarrow
Share of total General Fund expenditures		0.21%		0.20%	-6.4%	
ecreation & Cultural Total Governmental Expenditures						
Recreation & Cultural expenditures	\$	27,178	\$	25,155	-7.4%	
Share of total governmental expenditures		0.34%		0.29%	-13.1%	

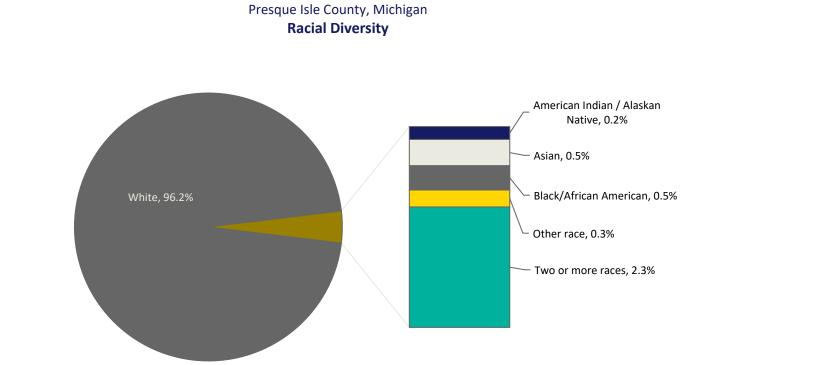
Recreation & Culture


Multiple Year Trends



Presque Isle County, Michigan | Performance Dashboard Fiscal Year 2022 | Prepared November 2023

Population Demographics





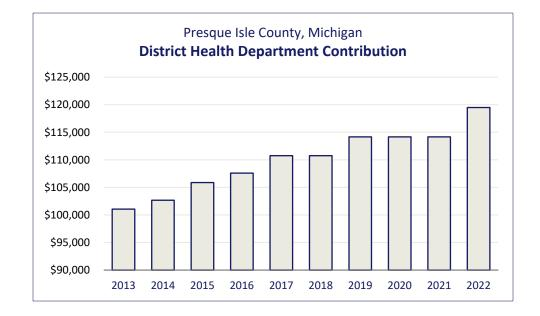
Multi-County Agencies

Agreements and Contributions

District Health Department #4

- Joint operation with Alpena and Cheboygan counties
- All financial operations are recorded in Alpena County
- The funding formula requires Presque Isle County to provide approximately 18% of the budget appropriations requirement.

	FY20-21	FY21-22	% Change	Trend
Annual contribution	\$ 114,164	\$ 119,492	4.7%	$\mathbf{\nabla}$



Multi-County Agencies

Agreements and Contributions - Continued

Northeast Michigan Community Mental Health Authority

- Operated jointly with Alpena and Alcona counties
- All financial operations are recorded in Alpena County
- The funding formula requires Presque Isle County to provide approximately 21% of the budget appropriation requirement

	FY20-21			FY21-22	% Change	Trend
Annual contribution	\$	49,764	\$	50,078	0.6%	$\overline{}$

